

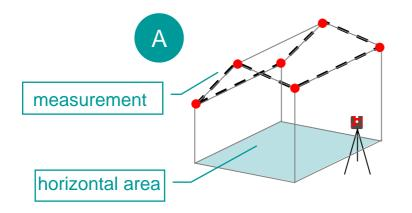
Leica 3D Disto Area & Volume, Roof Measurement

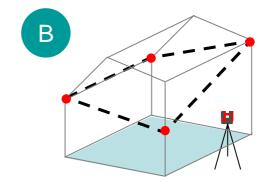


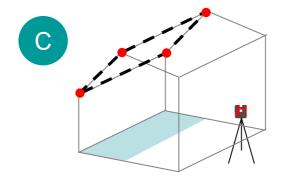
Horizontal Area

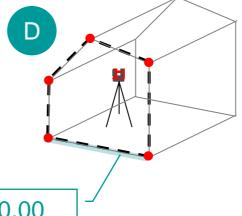
Measurements and Results









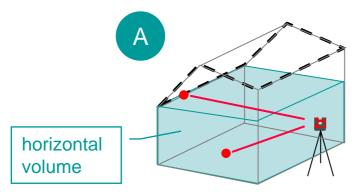


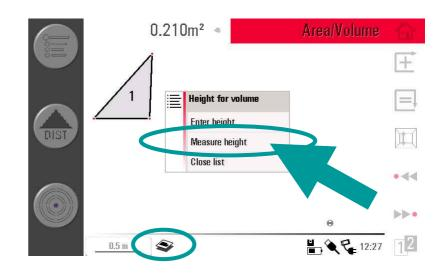
- when it has to be right

Area ~0.00

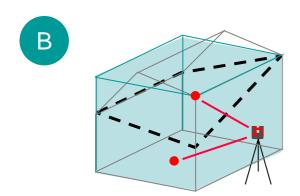
LeicaGeosystems

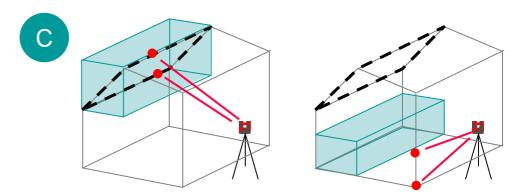
Horizontal VolumeMeasurements and results





Having measured the area you can enter a height or measure two points instead.



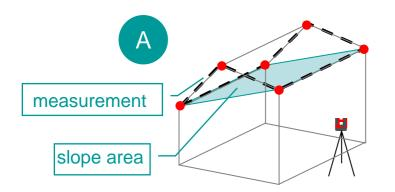


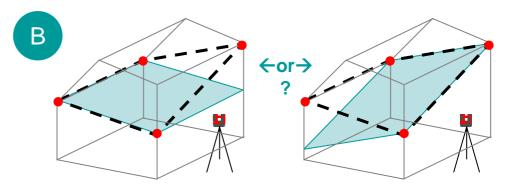


Slope Area

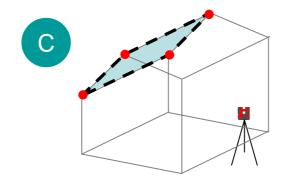
Measurements and Results

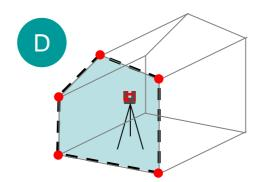






→ To avoid wrong results, all measured points should be on the tilted plane

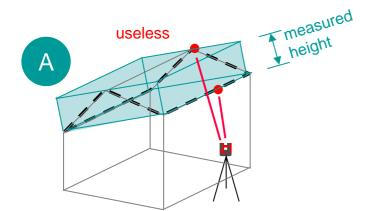


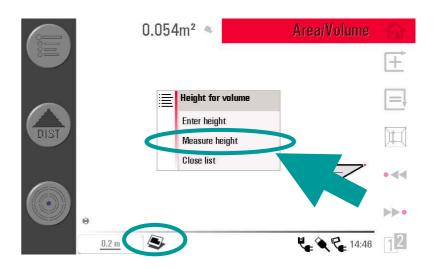




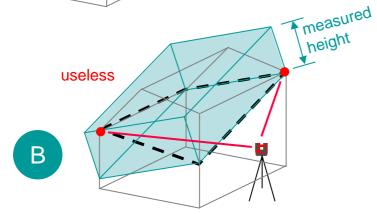
Slope Area

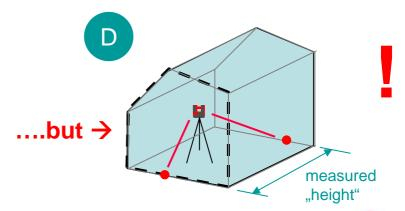
Measurements and Results





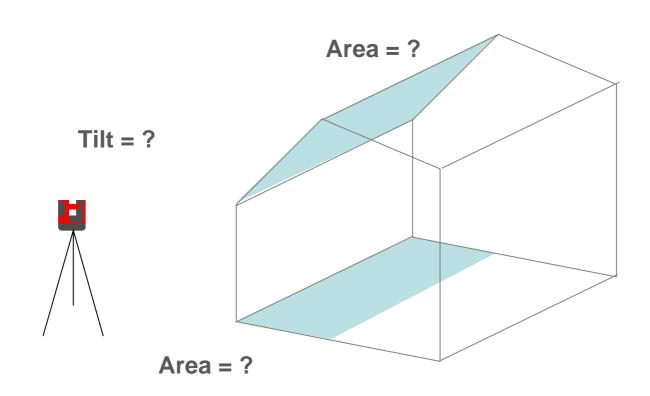
Having measured the area you can enter a height or measure two points instead.







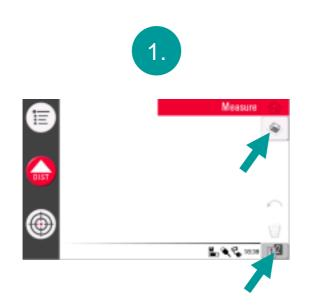







Roof Measurement





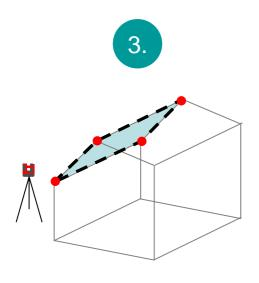
Start «Area» application



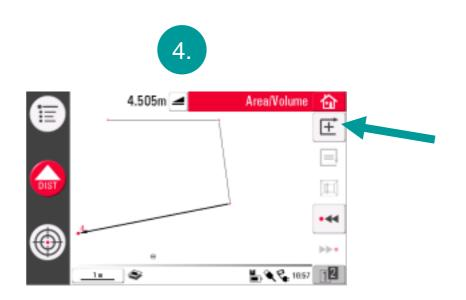
Select «horizontal area»







Measure 4 roof corners



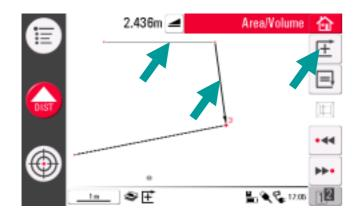
Press «add line» key



Roof Measurement



5.



Select next line, press «add key», repeat ...

6.



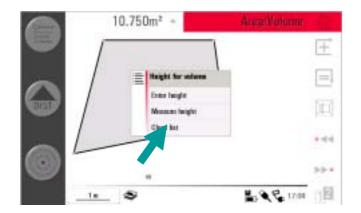
Finally press «close» key



Roof Measurement

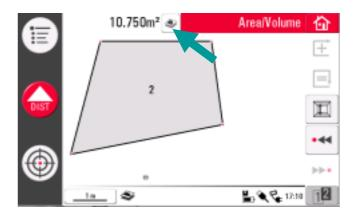


7.



popup appears; press "close list" if you do not need a volume

8.



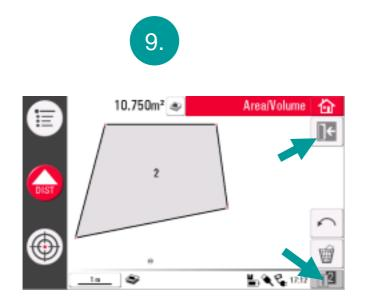
the horizontal area is displayed in the result window.

Press key to see more results.



Roof Measurement





quit "horizontal area"

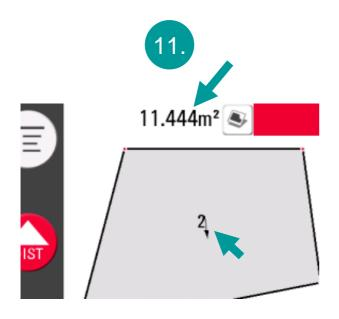


10.

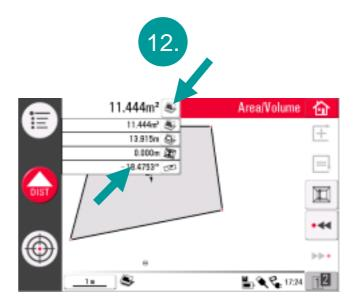
now start "slope area" application







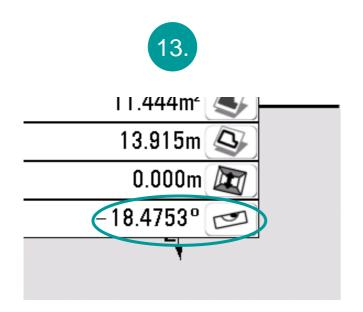
The slope area is displayed. The small arrow indicates the slope direction.



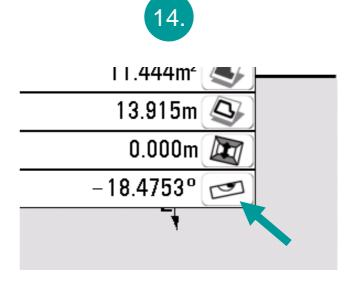
Press result key to see more. The tilt is displayed.







If you want the tilt to be displayed in other units...

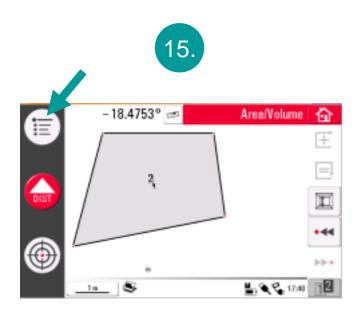


...press result selection



Roof Measurement





...open the menu....



16.

→ Settings → units → slope → select the desired unit



Roof Measurement







Applications	Snap Radius
File Manager	Assistant
Calculator	Units

the desired unit is displayed

- you can switch between "horizontal area" and "slope area" at any time
- you do not have to measure twice
- you can change the units at any time

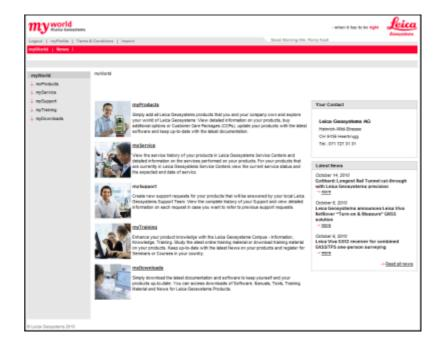


myworld

Further tutorials for download

If you register at myWorld@Leica Geosystems you will have access to a wide range of services, information and training material:

- warranty extension
- tutorials
- software updates
- support
- manuals
- ...
- ...



https://myworld.leica-geosystems.com www.3ddisto.com

