

# Leica 3D Disto Scan direction "point-to-point"

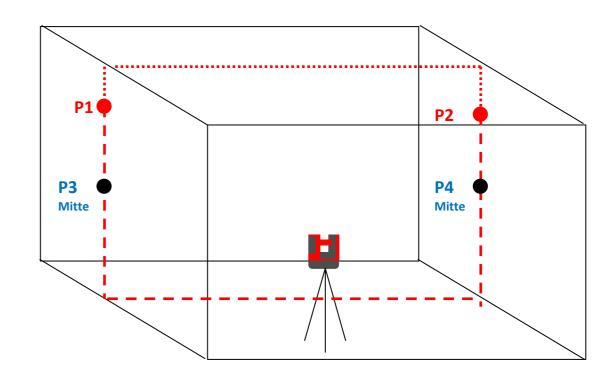


## Scan direction "point-to-point" Questions

#1- We want to scan between P1/P2 DOWN across the floor but the 3D will only scan up across the ceiling from P1/P2. How do we make it scan down between P1/P2?

#2- P3 & P4 are at midpoint of scan. Sometimes 3D will scan up. Sometimes it will scan down. We want it to scan down. What is logic in the direction of point to point scans?

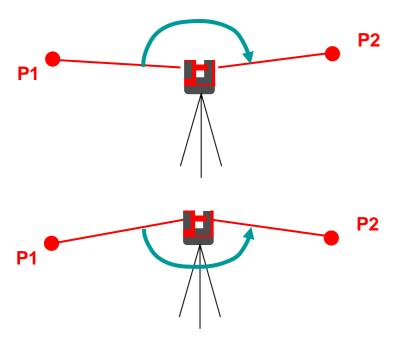
#3- Same questions apply to horizontal scan between 2 points. What is software logic for direction?

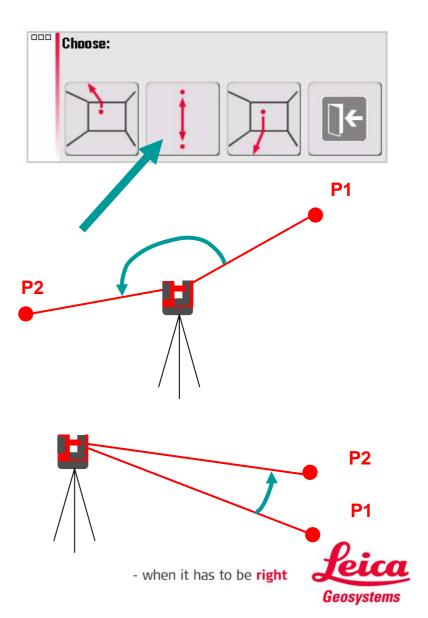




## Scan direction "point-to-point"

- A vertical scan direction "point to point"
  - Vertical angle <180° = scan sector
  - scan direction = P1 → P2



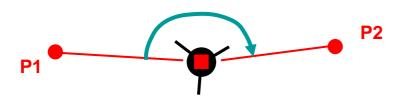


## Scan direction "point-to-point"

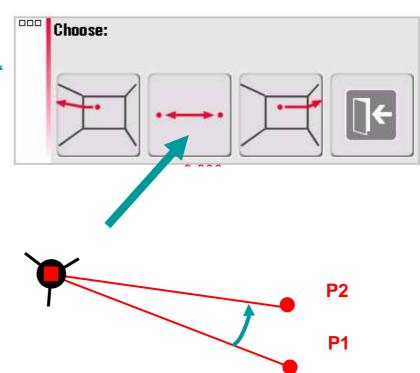
В

#### horizontal scan direction "point to point"

- Horizontal angle <180° = scan sector
- scan direction = P1 → P2







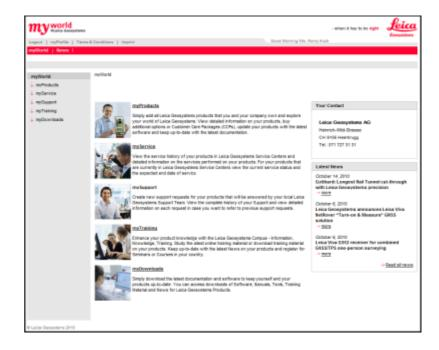


#### myworld

#### Further tutorials for download

If you register at myWorld@Leica Geosystems you will have access to a wide range of services, information and training material:

- warranty extension
- tutorials
- software updates
- support
- manuals
- ...
- ...



https://myworld.leica-geosystems.com www.3ddisto.com

