

Leica NA700 Series

Jobsite Tough, Clearly Precise



Whether you have to precisely layout a construction site, perform control measurements, collect height and angle data, align concrete forms, install ceilings and partitions, lay gravity flow pipe, locate underground services or complete site preparation and earthworks – Leica Geosystems offers the right instrument, construction laser or machine control installation specifically designed for your construction application.

Easy-to-use, jobsite tough, accurate and reliable – Leica Geosystems instruments and lasers ensure the efficient use of your materials and resources. High quality products, such as optical and electronic levels, construction lasers, total stations and machine automation systems, provide fast results, keep you working and increase your profitability.

When it has to be right.



Total Quality Management our commitment to total customer satisfaction.

Ask your local Leica Geosystems dealer for more information about our TQM program.

Illustrations, descriptions and technical data are not binding. All rights reserved.

Printed in Switzerland – Copyright Leica Geosystems AG, Heerbrugg, Switzerland, 2008.
726731enUS – XII.08 – RDV



Leica Jogger 20/24 Always ready for



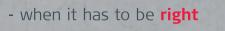
Leica Runner 20/24 Robust and cost-effective

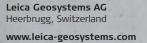


Leica NA2/NAK2 Precision level meeting the highest

Leica Sprinter Error-free leveling at the touch of







Leica NA700 The Most Robust Level. Jobsite Tough, Clearly Precise.

Even after a short drop onto the ground, a fall into water or vibrations from heavy construction machines, - with the Leica NA700 level you just carry on working. No checking or re-adjustment required. No hassle, no time wasted. Just precise, clear measurements day in, day out. Jobsite Tough, Clearly Precise. Guaranteed.

100 Years of Leica Geosystems Research, Development and Experience

In every Leica NA700 series level lies over a century of research and development from forefathers Kern Swiss and WILD Heerbrugg. Continuous application of the most modern technology has led to Leica Geosystems of today. We offer a wide range of surveying instruments and software, with a legendary reputation for precision and reliability that has been put to the test for decades on the building

Superior Performance, Superior Value Extreme robustness, the highest measurement precision and an extremely competitive price. All this in one package. No one else comes close.







So Easy to Use

can be read directly next to the telescope. Approximate targeting is made easy using the external sight. The image footscrews have adjustable resistance. is presented upright and precise target- Also, the Leica NA700 series may be ing is quick, courtesy of the doublesided mounted on flat or dome-head tripod. endless drives. The Leica NA728 and Leica NA730 have a rough/fine focus drive making your work even easier.



Free Choice

The circular bubble and horizontal circle Configure the level to suit your work and Probably the finest optics in the world. preferences. The horizontal circle can be Banish tired eyes forever. Ensures you read in either degrees or gons, the



Ergonomic Optics

are really aiming accurately at the target, even in extreme light conditions. A minimum target distance of 50 cm enables you to work in the tightest conditions.



Accessories

Simplify your work, increase your precision and make your Leica NA700 level into a complete set with original Leica Geosystems accessories, e.g. with the CTP104 aluminium tripod or the CTP104D domehead aluminium tripod and the CLR102 levelling staff.



CLR102

Register your Leica NA700 at www.leica-geosystems.com/registration to extend the warranty.



"Best in class" optics

Whether early in the morning or late in the evening – the Leica NA700 level continues to work, long after others have given up. Better contrast reduces the strain on your eyes and makes it easier to read the measurement. The building site is no place for compromise. That's why every Leica NA700 level uses our renowned optics. Which means: longer periods of use with reduced chances of error.

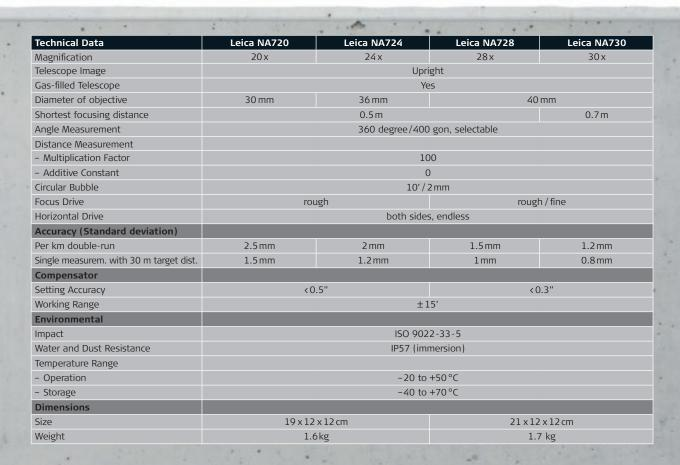


Water- and dust-proof

Leica NA700 series. High quality work- Leica NA700 level. In our quality telescope and the most modern technology mean that even after a water resistance up to IP57 (total immersion) of the IEC60529 standard.

Shock Resistant

Water, dust and dirt have no effect on the Even a short drop is no trouble to a manship matched with an intelligent assurance tests the Leica NA700 is design, watertight seals, a gas-filled subjected to impacts with an acceleration of up to 700 G. It has also passed the tough ISO9022-33-05 standard. total soaking you just carry on working. These quality tests ensure that the Leica NA700 series levels are tested for Leica NA700 can withstand the roughest treatment on site.



CTP104D